### NORTHFIELD, MN

### LEGEND

### EXISTING

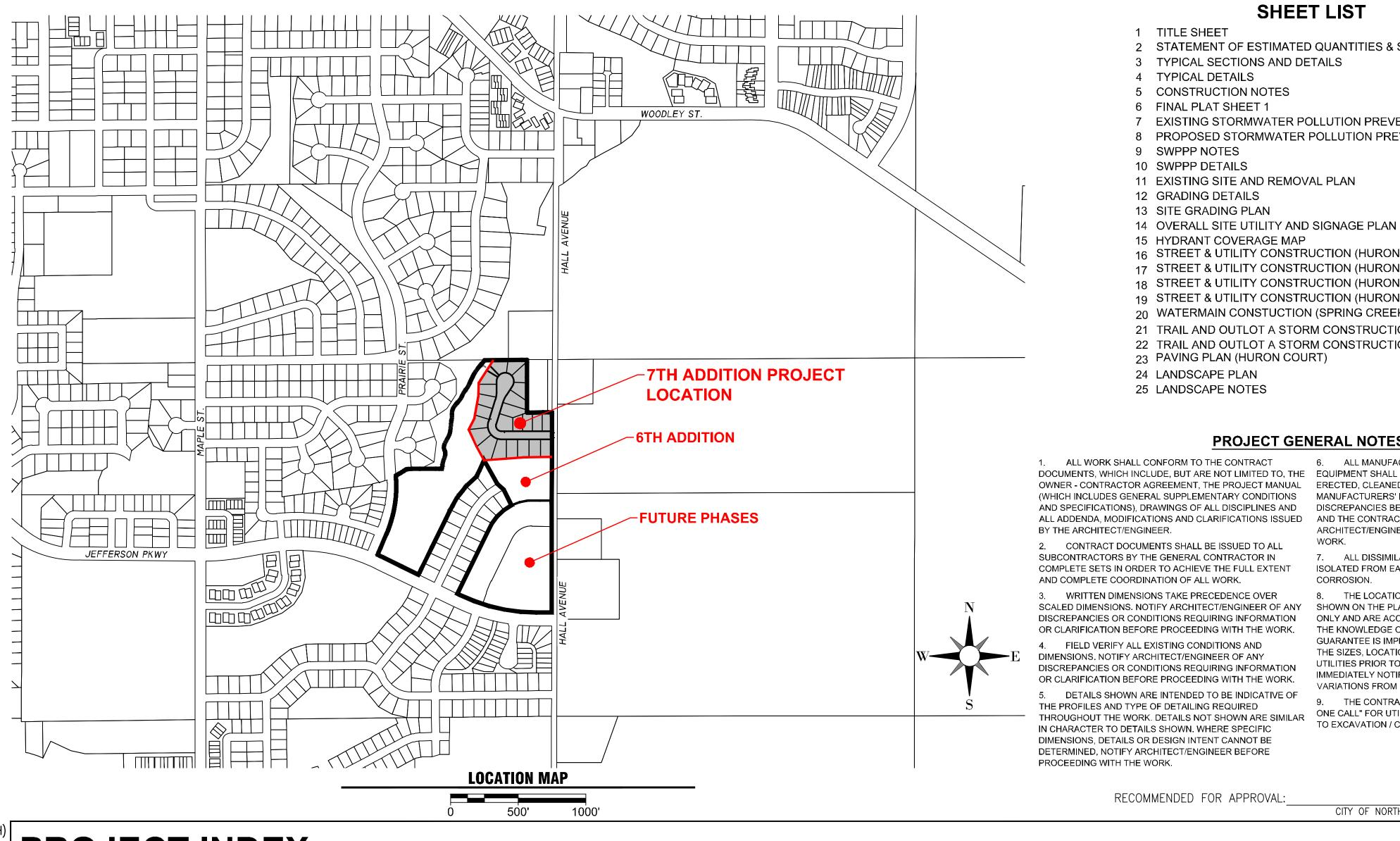
ΔΔ
w
——————————————————————————————————————
<del>مالد مالد مالد مالد مالد</del>
XXX
><
<<
<
<
— — UT — —
— — OE — —
UE
— — UTV — —
G
——————————————————————————————————————
<u> </u>
— — <u> </u>
$\sim$

-0-

### PROPOSED

CITY LIMITS SECTION LINE QUARTER SECTION LINE RIGHT OF WAY LINE PROPERTY / LOTLINE EASEMENT LINE ACCESS CONTROL WATER EDGE WETLAND BOUNDARY WETLAND / MARSH FENCE LINE CULVERT STORM SEWER SANITARY SEWER SANITARY SEWER FORCEMAIN WATER UNDERGROUND TELEPHONE OVERHEAD ELECTRIC UNDERGROUND ELECTRIC UNDERGROUND TV GAS UNDERGROUND FIBER OPTIC CONTOUR (MAJOR) CONTOUR (MINOR) DECIDUOUS TREE CONIFEROUS TREE TREE LINE MANHOLE CATCH BASIN **HYDRANT** VALVE CURB STOP POWER POLE UTILITY PEDESTAL / CABINET

LOT LINE RIGHT OF WAY EASEMENT CULVERT STORM SEWER STORM SEWER (PIPE WIDTH) - SANITARY SEWER = SANITARY SEWER (PIPE WIDTH) WATER OVERHEAD ELECTRIC UNDERGROUND ELECTRIC UNDERGROUND TV GAS CONTOUR MANHOLE CATCH BASIN HYDRANT VALVE



### **PROJECT INDEX:**

### **OWNER:**

SCHMIDT HOMES (STEVE SCHMIDT)	
1325 ARMSTRONG ROAD WEST	NW1/4
SUITE 210	TOWNS
NORTHFIELD, MN 55057	
PH: (507) 663-0482	NORTH
STEVE@SCHMIDTHOMES.COM	CITY O
	<b>RICE C</b>

# HILLS OF SPRING CREEK **7TH ADDITION RECORD PLAN FOR: GRADING AND UTILITIES**

**ADDRESS / LOCATION:** 

PROJECT

OF THE NW1/4 SECTION 07 **NSHIP 111N RANGE 19W** 

HFIELD TWP OF NORTHFIELD COUNTY, MINNESOTA

### MANAGING **OFFICE:**

**MSP OFFICE** 7900 International DR, Suite 550 Minneapolis, MN 55425

**PROJECT MANAGER: ANDY BRANDEL** EMAIL: ANDY BRANDEL@IS-GRP.COM



### SPECIFICATIONS REFERENCE

ALL CONSTRUCTION SHALL COMPLY WITH THE CITY OF NORTHFIELD REQUIREMENTS AND MnDOT STANDARD SPECIFICATIONS FOR CONSTRUCTION, 2014 EDITION, AN STANDARD SPECIFICATIONS FOR SANITARY SEWER, STO DRAIN AND WATERMAIN AS PROPOSED BY THE CITY ENG ASSOCIATION OF MINNESOTA 2013, UNLESS DIRECTED OTHERWISE.

### PROJECT DATUM

HORIZONTAL COORDINATES HAVE BEEN REFERENCED 1 NORTH AMERICAN DATUM OF 1983 (NAD83), 1996 ADJUST (NAD83(1996)) ON THE RICE COUNTY COORDINATE SYST

U.S. SURVEY FEET. ELEVATIONS HAVE BEEN REFERENCED TO THE NORTH AMERICAN VERTICAL DATUM OF 1988 (NAVD 88).

RTK GPS METHODS WERE USED TO ESTABLISH HORIZON AND VERTICAL COORDINATES FOR THIS PROJECT.

Architecture Engineering Environmental Planning

www.is-grp.con

RECORD

02/07/17

THIS DOCUMENT IS THE PROPERTY OF ISG AND MAY NOT BE USED, COPIED OR DUPLICATED WITHOUT PRIOR

WRITTEN CONSENT.

## ISG PROJECT # 15-18063 H+S GROUP

### SHEET LIST

2 STATEMENT OF ESTIMATED QUANTITIES & SCHEDULES

7 EXISTING STORMWATER POLLUTION PREVENTION PLAN 8 PROPOSED STORMWATER POLLUTION PREVENTION PLAN

16 STREET & UTILITY CONSTRUCTION (HURON COURT 17 STREET & UTILITY CONSTRUCTION (HURON COURT) 18 STREET & UTILITY CONSTRUCTION (HURON COURT) **19 STREET & UTILITY CONSTRUCTION (HURON COURT** 20 WATERMAIN CONSTUCTION (SPRING CREEK ROAD) 21 TRAIL AND OUTLOT A STORM CONSTRUCTION 22 TRAIL AND OUTLOT A STORM CONSTRUCTION

GENERAL NOTES	PROJECT
6. ALL MANUFACTURED ARTICLES, MATERIALS AND EQUIPMENT SHALL BE APPLIED, INSTALLED, CONNECTED, NUAL ERECTED, CLEANED AND CONDITIONED ACCORDING TO ONS MANUFACTURERS' INSTRUCTIONS. IN CASE OF AND DISCREPANCIES BETWEEN MANUFACTURERS' INSTRUCTIONS SUED AND THE CONTRACT DOCUMENTS, NOTIFY ARCHITECT/ENGINEER BEFORE PROCEEDING WITH THE WORK.	HILLS OF SPRING CREEK
7. ALL DISSIMILAR METALS SHALL BE EFFECTIVELY NT ISOLATED FROM EACH OTHER TO AVOID GALVANIC CORROSION.	7TH ADDITION RECORD PLAN
<ul> <li>8. THE LOCATION AND TYPE OF ALL INPLACE UTILITIES SHOWN ON THE PLANS ARE FOR GENERAL INFORMATION ONLY AND ARE ACCURATE AND COMPLETE TO THE BEST OF THE KNOWLEDGE OF I+S GROUP (ISG). NO WARRANTY OR GUARANTEE IS IMPLIED. THE CONTRACTOR SHALL VERIFY THE SIZES, LOCATIONS AND ELEVATIONS OF ALL INPLACE UTILITIES PRIOR TO CONSTRUCTION. CONTRACTOR SHALL IMMEDIATELY NOTIFY ENGINEER OF ANY DISCREPANCIES OR VARIATIONS FROM PLAN.</li> <li>9. THE CONTRACTOR IS TO CONTACT "GOPHER STATE ONE CALL" FOR UTILITY LOCATIONS, MINIMUM 2 DAYS PRIOR TO EXCAVATION / CONSTRUCTION (1-800-252-1166)</li> </ul>	NORTHFIELD MN   REVISION SCHEDULE   NO DATE   DESCRIPTION     I     I     I   I   I     I     I
L: 20 CITY OF NORTHFIELD ENGINEER	FILE NAME18063 TITLE AS-BUILTDRAWN BYJDMDESIGNED BY-REVIEWED BY-ISSUE DATE02/07/17CLIENT PROJECT NO
B.M. ELEVATION = 1009.40 TNFH SW CORNER INTERSECTION MICHIGAN DR. AND HALL AVENUE	TITLE <b>TITLE SHEET</b>
	SHEET
NTAL THIS PROJECTS TOPOGRAPHIC SURVEY CONSISTS OF DATA COLLECTED BY ISG, Inc. IN JULY 2015	OF 23



## HILLS OF SPRING CREEK SEVENTH ADDITION

INSTRUMENT OF DEDICATION

KNOW ALL PERSONS BY THESE PRESENTS: That Sumac Properties, Inc., a Minnesota corporation, owner of the following described property:

Outlot R, Hills of Spring Creek, according to the recorded plat thereof, Rice County, Minnesota.

All that part Outlot S, Hills of Spring Creek, according to the recorded plat thereof, City of Northfield, Rice County, Minnesota, described as

Commencing at the northeast corner of Lot 10, Block 3, said Hills of Spring Creek; thence North 29 degrees 00 minutes 11 seconds West (assumed bearing) on the easterly line of said Outlot S, 116.37 feet to the point of beginning; thence North 48 degrees 42 minutes 05 seconds East on said easterly line, 111.52 feet; thence northwesterly 30.88 feet on said easterly line and on a circular curve, concave to the northeast, not tangent to previous line, said curve has a radius of 60.00 feet, a central angle of 29 degrees 29 minutes 21 seconds and a 30.54 foot chord that bears North 26 degrees 34 minutes 22 seconds West; thence North 79 degrees 13 minutes 25 seconds. West, not tangent to previous curve, on said easterly line, 130.00 feet; thence South 24 degrees 41 minutes 41 seconds East, 137.83 feet to the point of beginning.

Has caused the same to be surveyed and platted as HILLS OF SPRING CREEK SEVENTH ADDITION and does hereby dedicate to the public, for public use, the public way and the drainage and utility easements as created by this plat.

In witness whereof said Sumac Properties, Inc., a Minnesota corporation, has caused these presents to be signed by its proper officer this 8th day of December, 2015.

Signed: Sumac Properties, Inc. 5th Schirt

State of Minnesota County of Rice

This instrument was acknowledged before me on December 8th, 2015 by Steve Schmidt, President, of Sumac Properties, Inc., a Minnesota corporation, on behalf of the corporation.

Mikayla Fischer Mikayla Fischer Notary Public Minnesota My Commission Expires 01/31/2018

### SURVEYOR'S CERTIFICATE

I, Daniel L. Stueber, do hereby certify that this plat was prepared by me or under my direct supervision; that I am a duly Licensed Land Surveyor in the State of Minnesota; that this plat is a correct representation of the boundary survey; that all mathematical data and labels are correctly designated on this plat; that all monuments depicted on this plat have been or, will be correctly set within one year; that all water boundaries and wet lands, as defined in Minnesota Statutes, Section 505.01, Subd. 3, as of the date of this certificate are shown and labeled on this plat; and all public ways are shown and labeled on this plat.

Dated this ZTA day of December , 2015.

200 H Daniel L. Stueber, Land Surveyor Minnesota License No. 43110

State of Minnesota County of Blue Earth

This instrument was acknowledged before me on **December 7**, 2015 by Daniel L. Stueber, Licensed Land Surveyor.

Int q. Uh Kent A. Hays Notary Public, Minnesota

My Commission Expires Jan. 31, 2020

### LEGEND

IRON MONUMENT FOUND INDICATES 1/2" DIA. x 18" LONG SOLID IRON PIPE SET WITH PLASTIC CAP MARKED BY

ISG, LICENSE NO. 43110 TO BE SET BEFORE TIME OF RECORDING INDICATES 1/2" DIA. x 18"

LONG SOLID IRON PIPE SET WITH PLASTIC CAP MARKED BY ISG, LICENSE NO. 43110 TO BE SET WITHIN ONE YEAR OF

CITY COUNCIL, CITY OF NORTHFIELD, MINNESOTA

This plat of HILLS OF SPRING CREEK SEVENTH ADDITION, was approved and accepted by the City Council of the City of Northfield, Minnesota at a regular meeting thereof held this 6th day of October , 2015, and said plat is in compliance with the provisions of Minnesota Statutes, Section 505.03, Subd. 2.

Dans Sthan Deba Rittle

### RICE COUNTY SURVEYOR

I hereby certify that in accordance with Minnesota Statutes, 505.021, Subd. 11, this plat has been reviewed and approved this \_\_\_\_\_ day of December, 2015.

Michael Fangman, Rice County Surveyor

#### RICE COUNTY AUDITOR/TREASURER

I hereby certify that the current and delinquent taxes on the lands described within are paid and the transfer is entered this 17th Way of December, 2015.

Fran windschitl onk Fran Windschitl, Rice County Auditor/Treasurer

### RICE COUNTY RECORDER


I hereby certify that this instrument was filed in this office this  $\underline{187}$  day of  $\underline{0elember}$ , 2015, at 1:00 o'clock  $\underline{P}$ .M. and was duly recorded as Document No. 6841>9

Jucy VanEnp

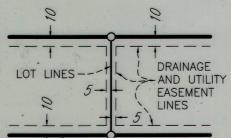
### RICE COUNTY REGISTRAR OF TITLES

I hereby certify that this instrument was filed in this office this 18th day of <u>Pecerkin</u>, 20<u>15</u>, at <u>1:03</u> o'clock <u>P</u>.M. and was duly recorded as Document No. <u>53149</u>.

Judy Van Erp, Rice County Registrar of Titles

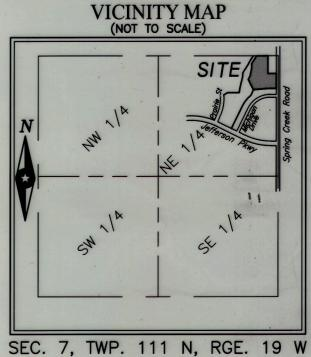


DRAINAGE AND UTILITY EASEMENTS ARE SHOWN THUS:



-RIGHT-OF-WAY LINE

BEING 5 FEET IN WIDTH AND ADJOINING LOT LINES AND BEING 10 FEET IN WIDTH AND ADJOINING RIGHT-OF-WAY LINES AND REAR LOT LINES, UNLESS OTHERWISE INDICATED ON THE PLAT.



Rice County, Minnesota

