# **RICE COUNTY HIGHWAY EASEMENT**

Project Number:	SAP 066-601-020
CSAH / CR No.:	CSAH 1
Parcel Number:	19
<b>PID Number:</b>	22.11.4.76.045

Name of Owner(s): City of Northfield, a political subdivision of the State of Minnesota 801 Washington Street Northfield, MN 55057

#### **GRANT OF PERMANENT EASEMENT**

The City of Northfield, a municipal corporation under the laws of the State of Minnesota,

"Grantor", in consideration of One and No/100 Dollars (\$1.00) and other good and valuable consideration, the receipt and sufficiency of which is hereby acknowledged, hereby grants unto the County of Rice, the Grantee, hereinafter referred to as the "County", its successors and

assigns, the following easement:

1. A permanent easement for public highway, drainage, and utility purposes over,

on, across, under, and through the land situated in the County of Rice, State of Minnesota, as legally described on the attached Exhibit "A", which is attached hereto and incorporated herein

by reference (the "permanent easement premises"), including the rights of the County, its contractors, employees, agents, and assigns, to enter upon the permanent easement premises at all reasonable times to construct, reconstruct, inspect, repair, and maintain said public highway, drainage, and utility systems over, across, on, under, and through the permanent easement premises, together with the right to excavate, grade, level, fill, construct, operate, maintain, use, alter, repair and remove a public highway, trails, sidewalks, storm sewers, sanitary sewers, other public utilities, boulevards and appurtenances thereto. The permanent easement premises is depicted on the Rice County Highway Right of Way Plat No. 33 as Parcel 19 on Exhibit B, which is attached hereto and incorporated herein by reference.

The Grantee shall restore any and all disturbed areas within the permanent easement premises back to as close to original condition asis reasonably practicable given the rights granted hereunder.

The above named Grantor, for themselves, their successors and assigns, do hereby covenant with the County, its successors and assigns, that it is well seized in fee title of the above described easement premises; that they have the sole right to grant and convey the easement to the County; that there are no unrecorded interests in the easement premises; and that they will indemnify and hold the County harmless for any breach of the foregoing covenants.

The Grantee shall be responsible for recording this instrument and any associated fees or expenses.

Grantor and Grantee agree to correct any legal descriptions contained herein if there is a mistake discovered, including any mistakes or discrepancies revealed by an accurate survey of the property identified herein.

2

IN TESTIMONY WHEREOF, the Grantor hereto has signed this document this \_\_\_\_\_ day

of \_\_\_\_\_, 2017.

### **GRANTOR:**

#### CITY OF NORTHFIELD, MINNESOTA

By: \_\_\_\_\_

Rhonda Pownell, Its Mayor

ATTEST:

By: \_\_\_\_\_ Deb Little, Its City Clerk

STATE OF MINNESOTA ) ) ss. COUNTY OF RICE )

The foregoing instrument was acknowledged before me this \_\_\_\_\_day of \_\_\_\_\_ 20\_\_\_\_\_, by Rhonda Pownell as Mayor and Deb Little as City Clerk on behalf of the City of Northfield, a municipal corporation under the laws of the State of Minnesota, Grantor.

Notary Public

This instrument was drafted by:

Rice County Attorney's Office 218 NW 3<sup>rd</sup> Street Faribault, MN 55021

### **EXHIBIT** A

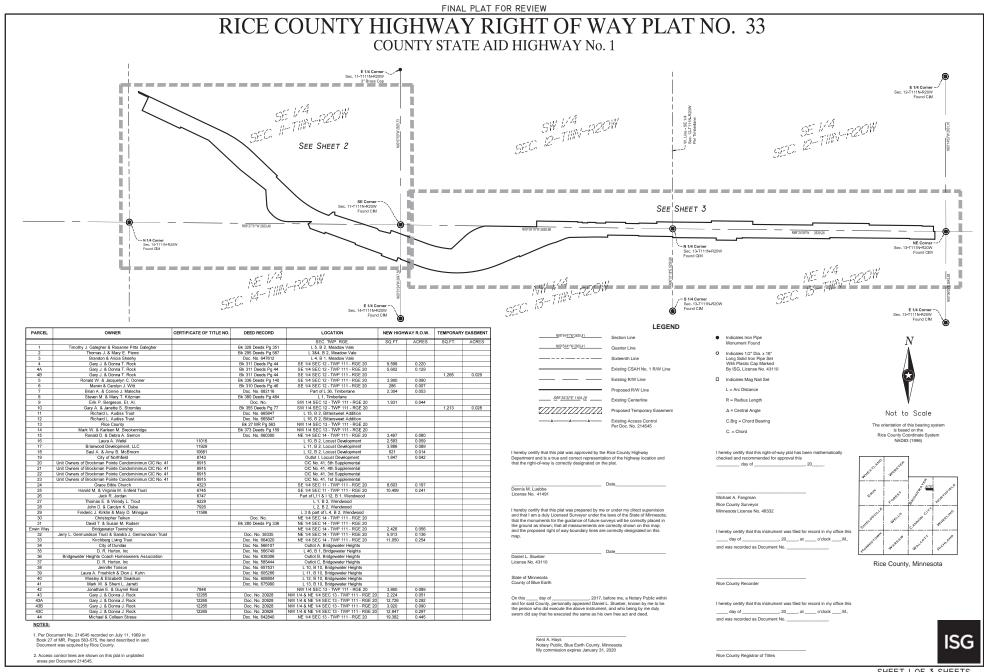
#### Legal Description of Permanent Easement Premises

S.A.P. 66-601-020 Parcel 19

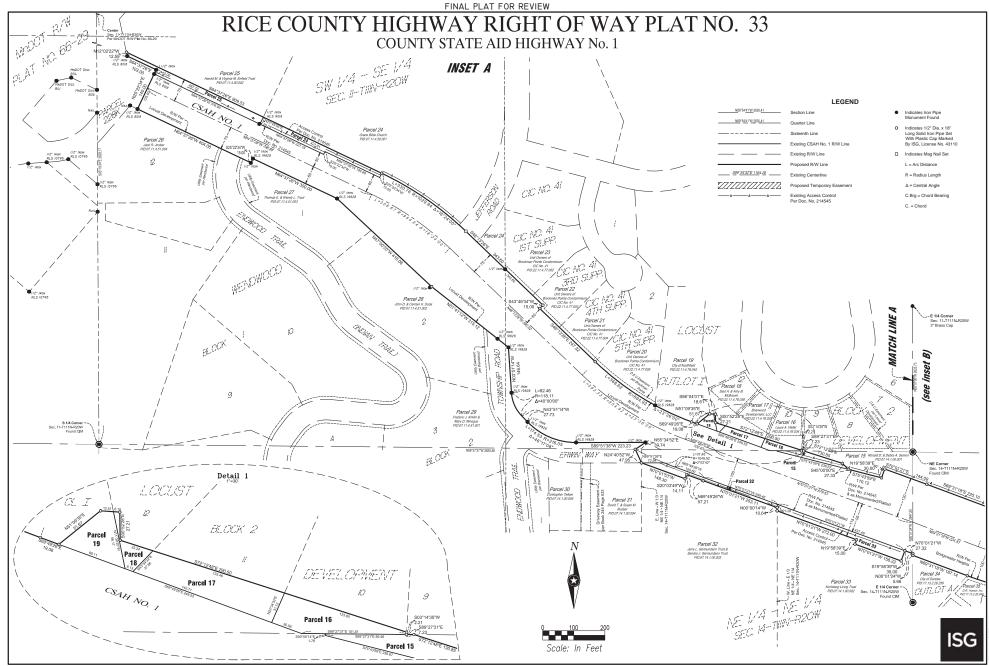
Permanent easement for highway purposes, which is denoted and shown as that portion of Parcel 19 on RICE COUNTY HIGHWAY RIGHT OF WAY PLAT NO. 33, according to the record plat thereof, on file in the Office of the County Recorder, in and for Rice County, Minnesota; over, under and across that part of Southeast Quarter of Section 11, Township 111 North, Range 20 West of the 5<sup>th</sup> P.M., Rice County, Minnesota. (Permanent easement premises is approximately 1,847 square feet or 0.042 acres)

## EXHIBIT B

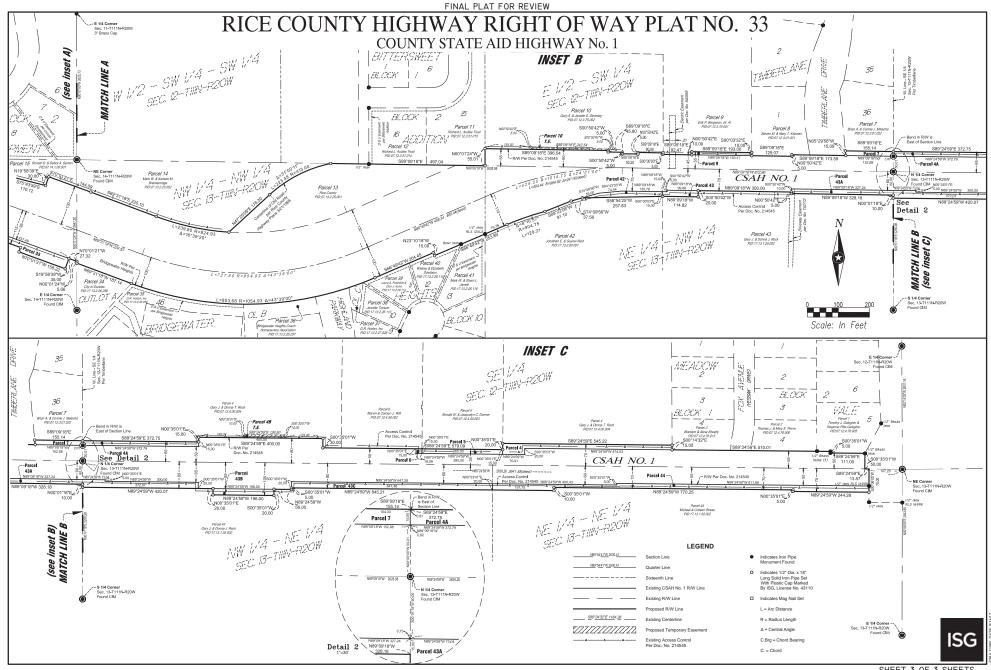
Rice County Highway Right of Way Plat No. 33



SHEET I OF 3 SHEETS



SHEET 2 OF 3 SHEETS



SHEET 3 OF 3 SHEETS