

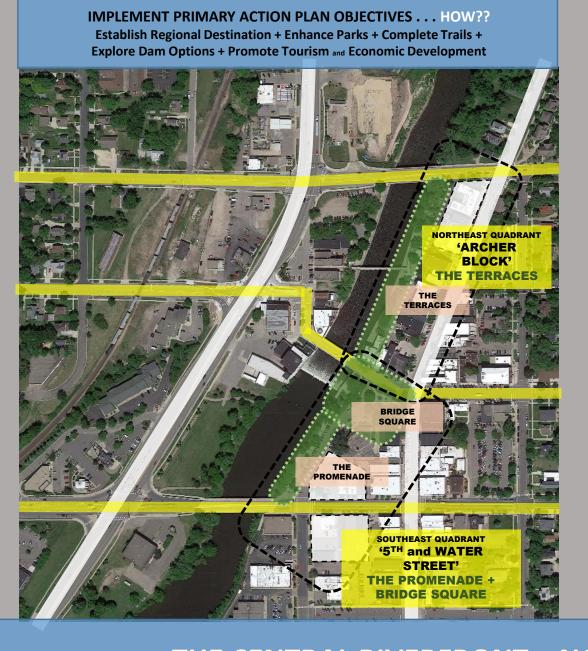






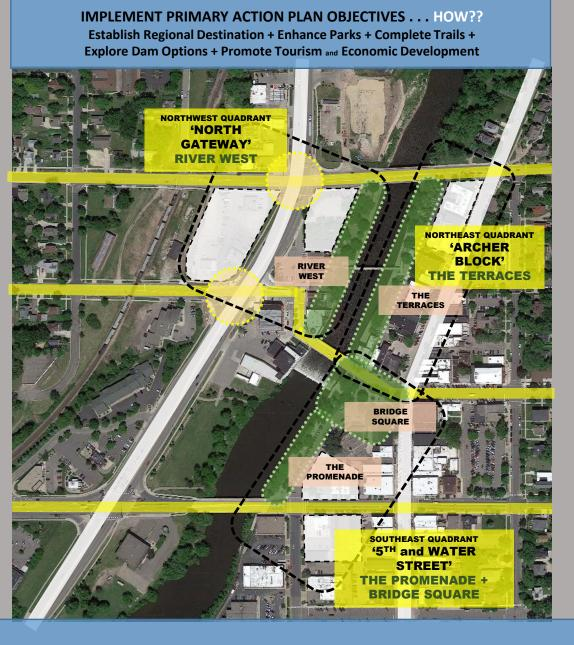
THE CENTRAL RIVERFRONT – SOUTHEAST QUADRANT

5<sup>TH</sup>and Water Street Development + The Promenade and Bridge Square

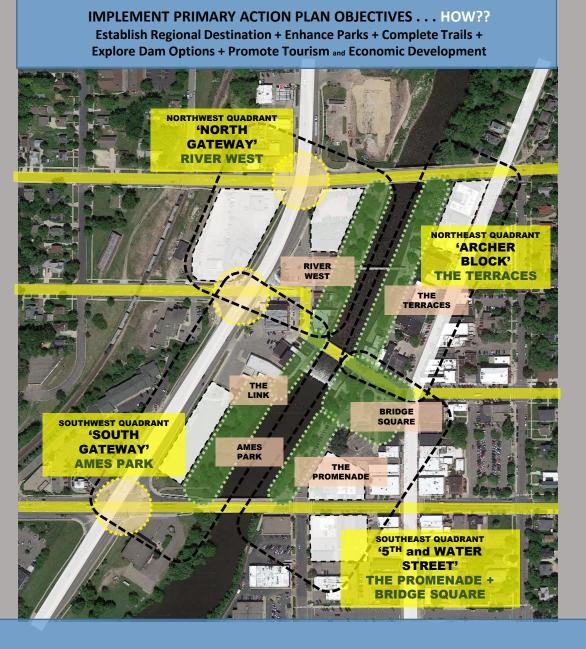




**Archer Block [4<sup>th</sup> Street to 2<sup>nd</sup> Street] + The Terraces** 

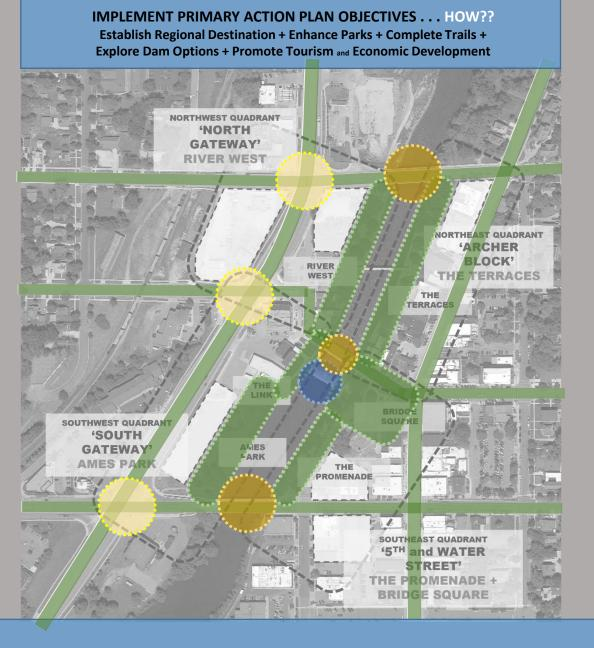








THE CENTRAL RIVERFRONT — SOUTHWEST QUADRANT Potential Development Site + Ames Park, The Link and Highway 3





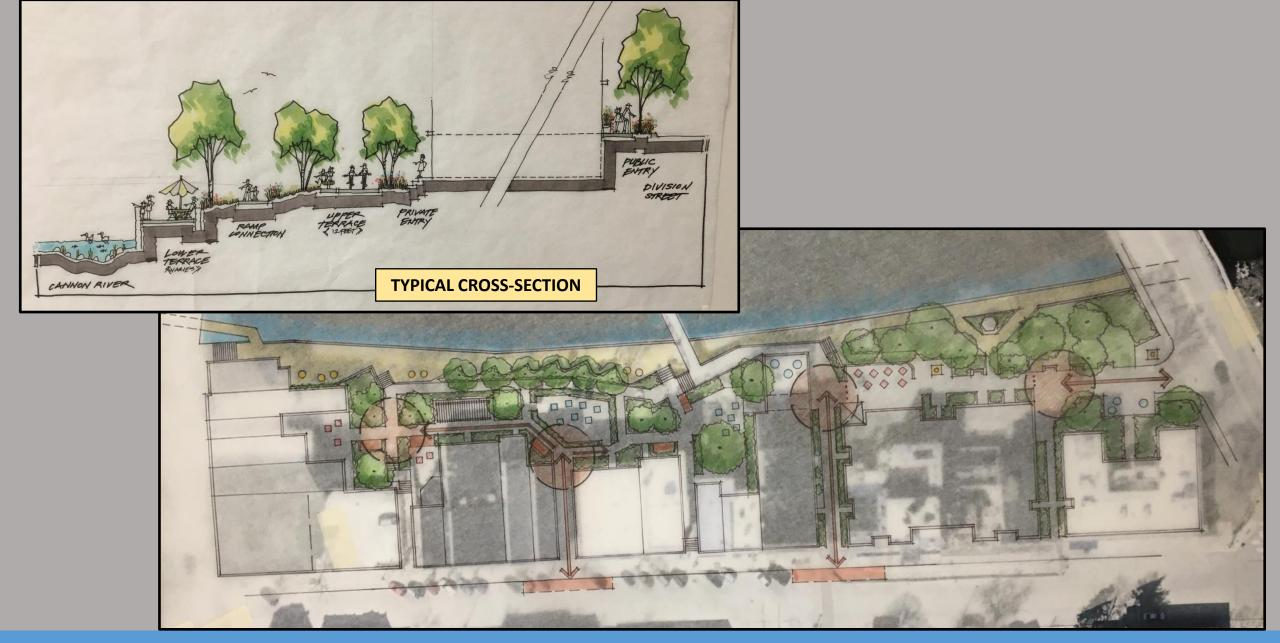









CREATING A SHARED VISION + IMPLEMENTATION PLAN HOW to transform your riverfront



























## **HIGHWAY 3 IMPROVEMENTS**

making it safe and inviting for pedestrians and bicycles