



# Jefferson Parkway Mill & Overlay and Mill Towns Trail Improvements

**Feasibility Report Presentation** 

City Council Meeting

October 3<sup>rd</sup>, 2023

## **Agenda**

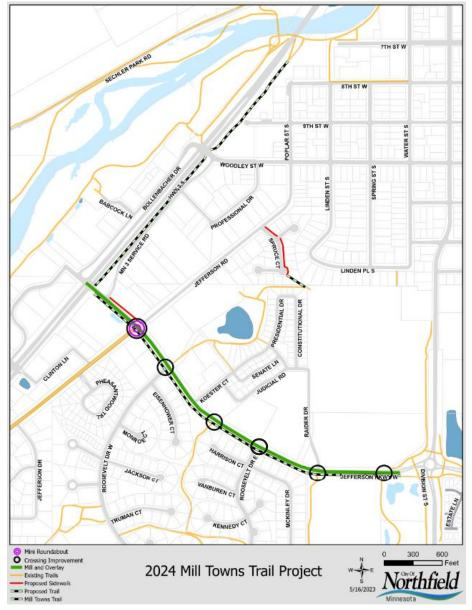
- Project Scope
- Proposed Improvements
- Public Feedback
- Project Costs & Funding
- Project Schedule





### **Project Scope**

- Mill & Overlay of Jefferson Parkway from TH 3 to TH 246
- Intersection Crossing Improvements
- Mini Roundabout Construction
- Mill Towns Trail Construction
- Sidewalk Installation
- ADA Improvements

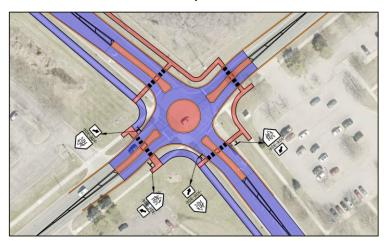




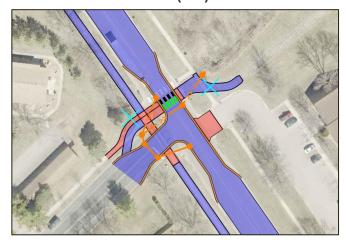


#### **Intersection Crossing Improvements**

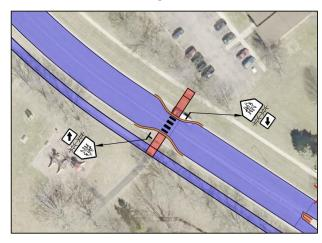
Jefferson Parkway & Jefferson Road



Jefferson Parkway & Roosevelt Drive (W)



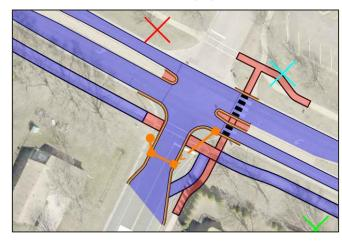
Jefferson Parkway at Jefferson Park





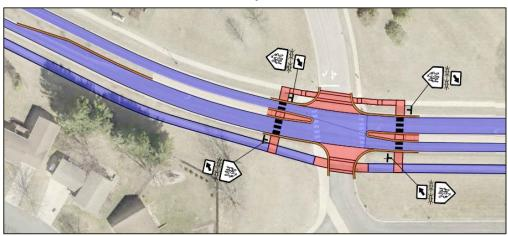
#### **Intersection Crossing Improvements**

Jefferson Parkway & Roosevelt Drive (E)



 Some difficulty turning left onto Jefferson Pkwy. Traffic study can be completed at later date.

Jefferson Parkway & Raider Drive



Left turn lane lengthened to 300' per intersection study

### Jefferson Parkway at Bridgewater Exit









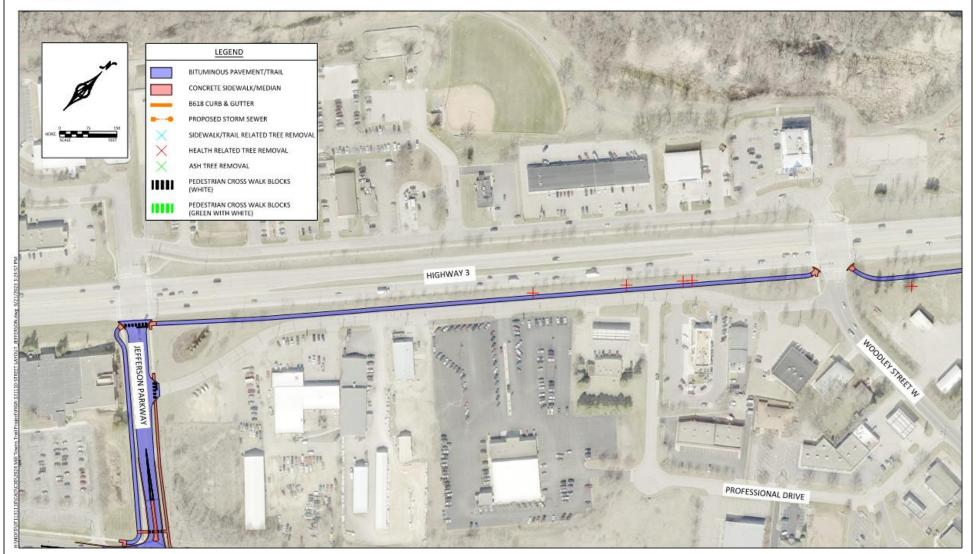


#### JEFFERSON PKWY MILL & OVERLAY & MILL TOWNS TRAIL IMPROVEMENTS CITY OF NORTHFIELD

FIGURE 3: PROPOSED IMPROVEMENTS



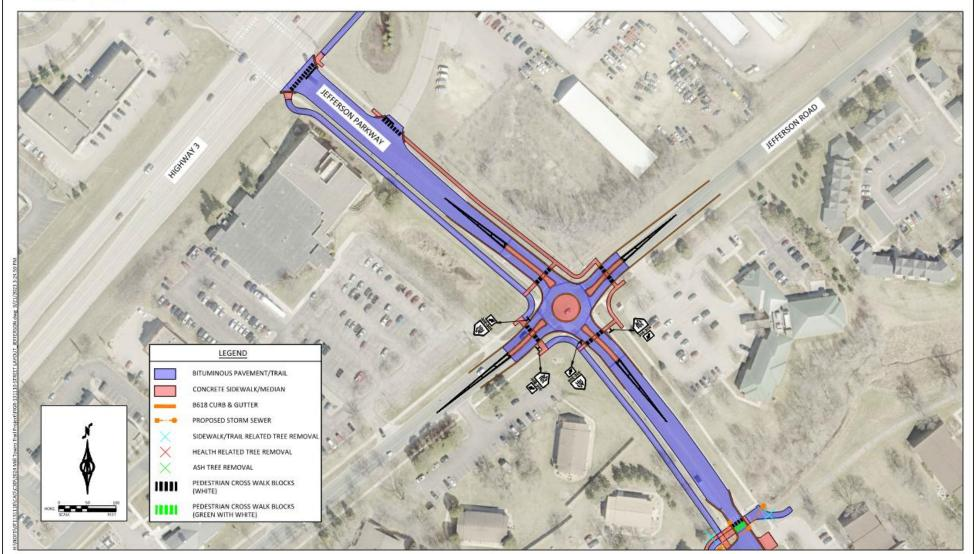














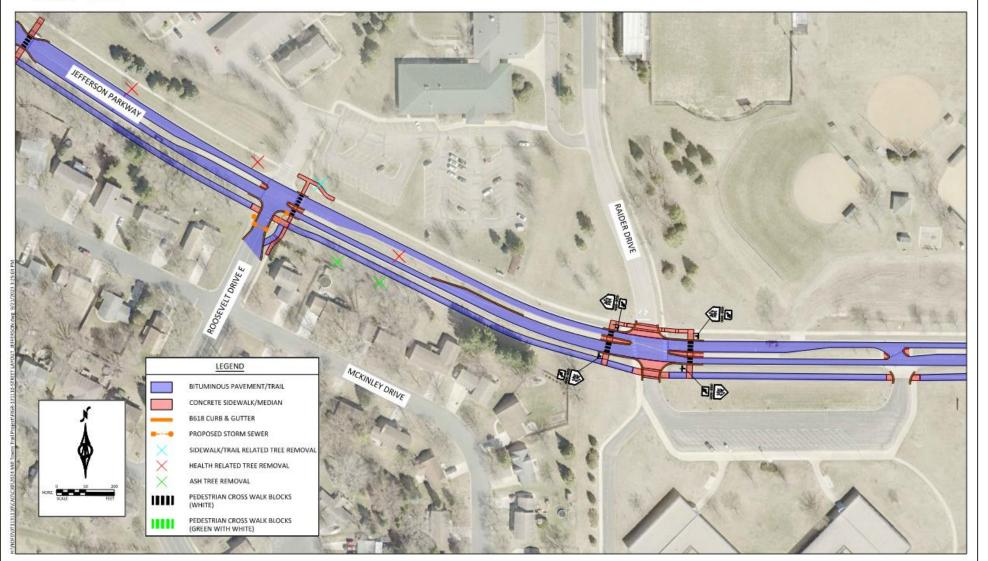
















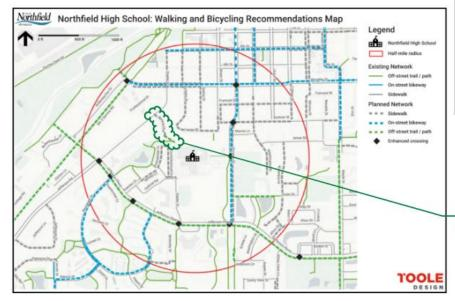








**Spruce Court Sidewalk & Trail** 





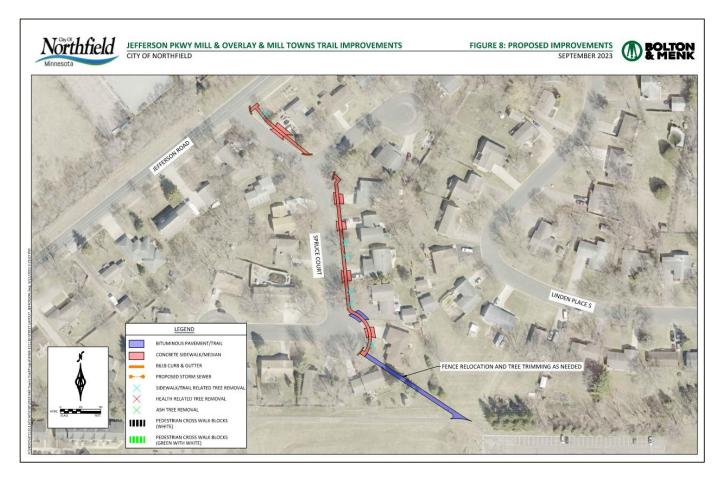
20' Utility, Walkway, & Drainage Easement Shown on Original Plat Documents

Planned sidewalk and off-street trail shown on the City's Planned Walking and Bicycle Network



#### **Spruce Court Sidewalk & Trail**

- Walk located on east side of Spruce Court
  - Fewer trees impacted
  - No pedestrians crossing through cul-desac
- Trail connection
  - Drainage concerns to be addressed during final design
  - Fence relocation and tree trimming as needed
  - Work with school on pedestrian striping from trail connection across parking lot





#### **Public Feedback**

#### Neighborhood Meeting #1

- August 23<sup>rd</sup>, 2023
- Shared Overall Project Scope
- Collected Feedback via in-person comments and comment cards
- Expressed desire for a boulevard to separate trail from roadway

- Requests to minimize impacts to trees and private property
- Concerns regarding pedestrian safety at existing crossings
- Desire for multiple enhanced crossings at Jefferson Parkway and Jefferson Road



### **Estimated Project Costs & Funding**

#### • Estimated Project Costs Include:

- 1% Art Allowance
- 10% Contingency on Estimated Construction Costs
- 20% Overhead for Legal, Engineering, Administrative, and Finance Costs

#### Project Funding Sources:

- City Bonding
- City Franchise Fees
- Storm Sewer Utility Fund
- Sanitary Sewer Utility Fund
- Watermain Utility Fund



### **Estimated Project Costs & Funding**

Estimated Project Costs	
Proposed Improvements	Total Project Costs
Streets	\$2,987,665.00
Sanitary Sewer	\$8,359.00
Watermain	\$20,051.00
Storm Sewer	\$399,748.00
Total Project Costs	\$3,415,823.00

Project Funding Sources		
Funding Source	Estimated Funding	
City Bonding	\$2,587,655.00	
City Franchise Fees	\$400,000.00	
City Utility Fund – Storm Sewer	\$399,748.00	
City Utility Fund – Sanitary Sewer	\$8,359.00	
City Utility Fund - Watermain	\$20,051.00	
Total Funding	\$3,415,823.00	



### **Anticipated Project Schedule**

May 16, 2023City Council Order Preparation of Feasibility Report		
August 23, 2023 Neighborhood Meeting #1		
September 12, 2023Council Work Session for Direction on Draft Feasibility Report		
October 3, 2023 Council Meeting to Accept Feasibility Report & Authorize Preparation of Plans & Specifications		
January 17, 2024 Neighborhood Meeting #2		
February 6, 2024Council Meeting to Approve Plans and Specifications and Order Advertisement for Bids		
March 7, 2024 Bid Opening		
March 12, 2024 Accept Bids and Award Contract		
June 2024 – August 2024		



### **Project Influence**

